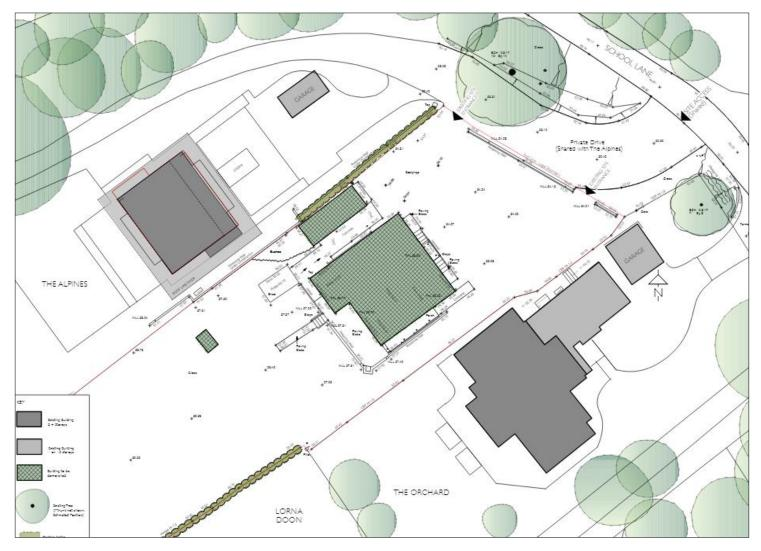
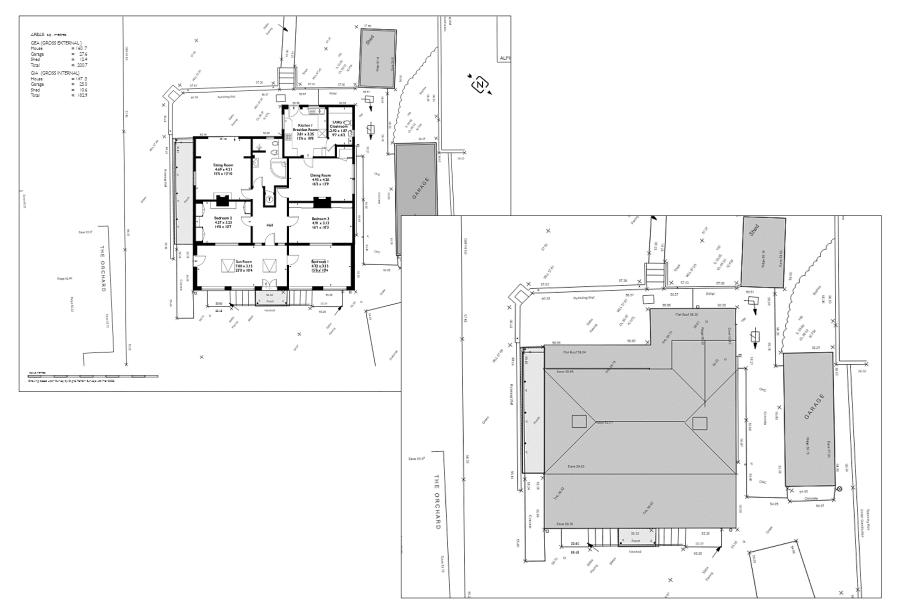


Winchester

EXISTING SITE PLAN



EXISTING FLOOR AND ROOF PLANS



EXISTING NORTH-EAST AND SOUTH-EAST ELEVATIONS



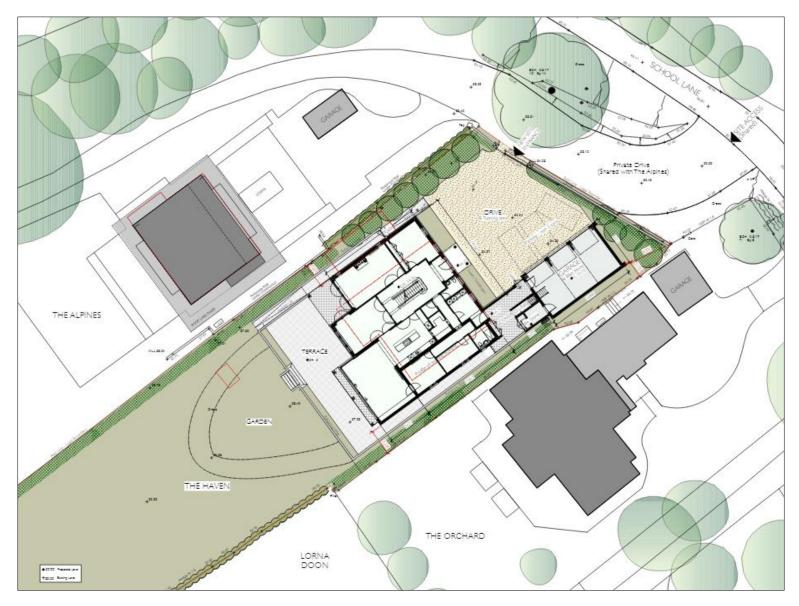
EXISTING SOUTH-WEST AND NORTH-WEST ELEVATIONS



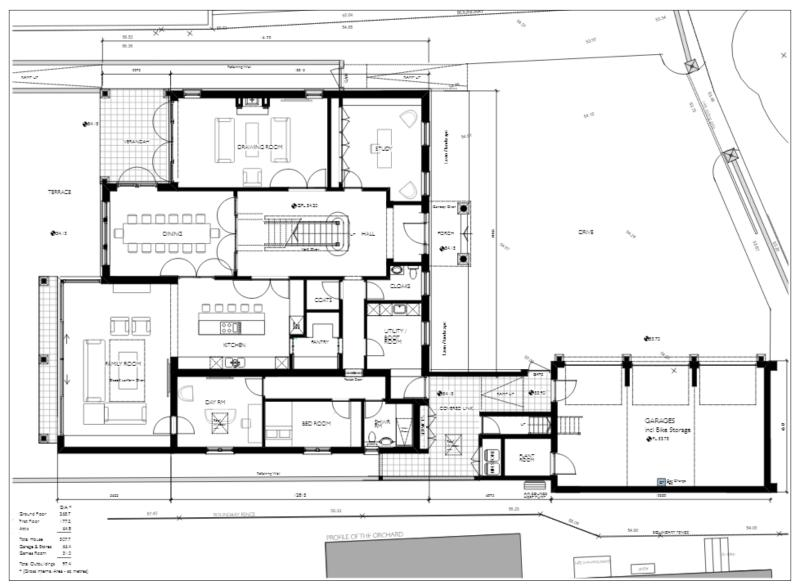
PROPOSED SITE PLAN



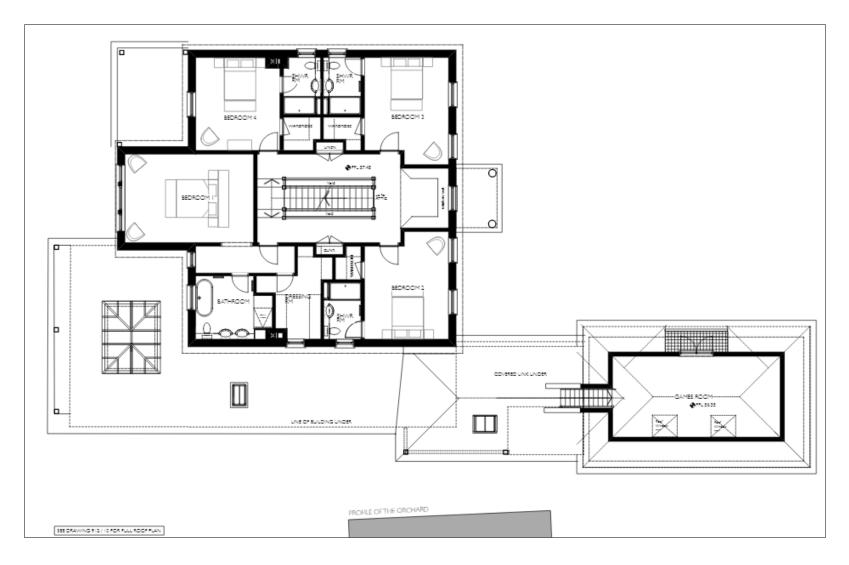
PROPOSED SETTING OUT PLAN



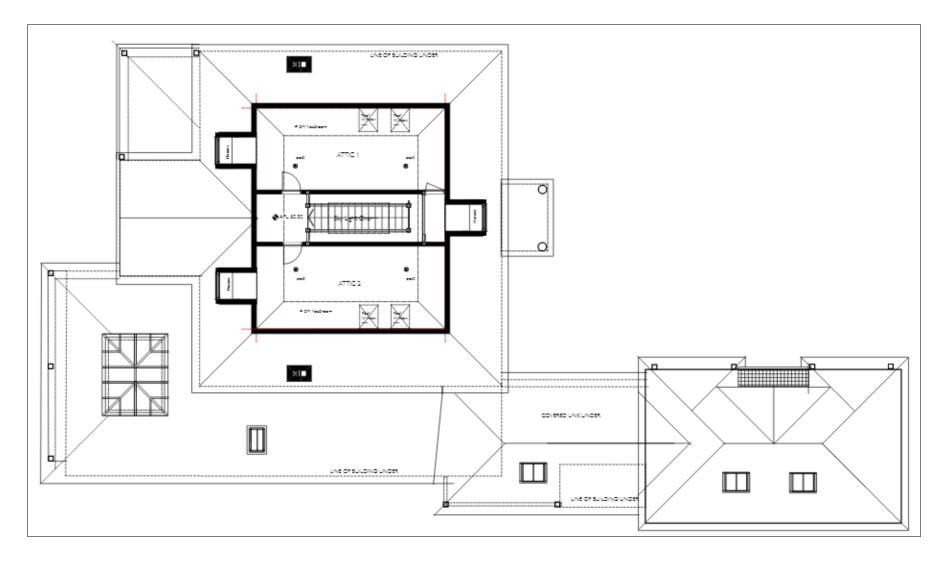
PROPOSED GROUND FLOOR PLAN



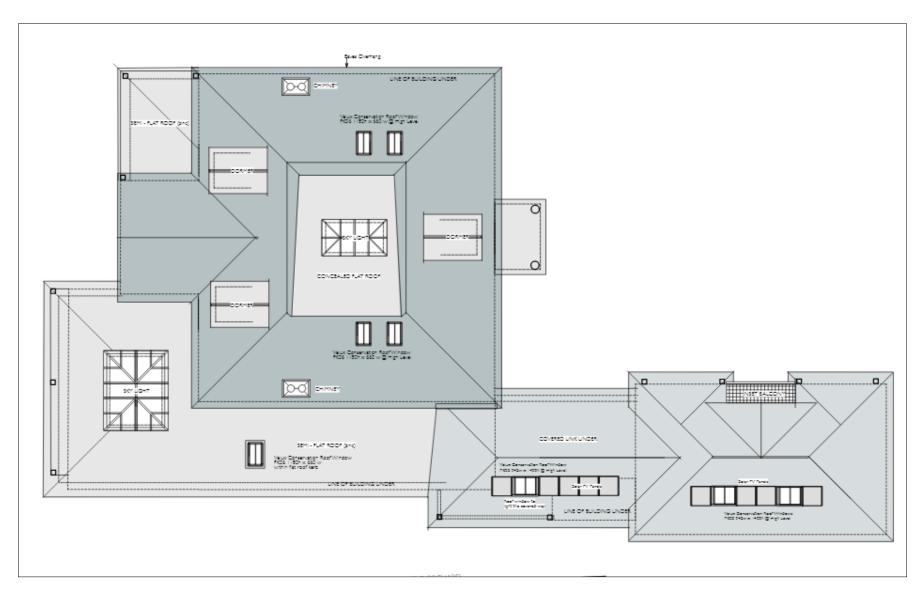
PROPOSED FIRST FLOOR PLAN



PROPOSED ATTIC FLOOR PLAN



PROPOSED ROOF PLAN



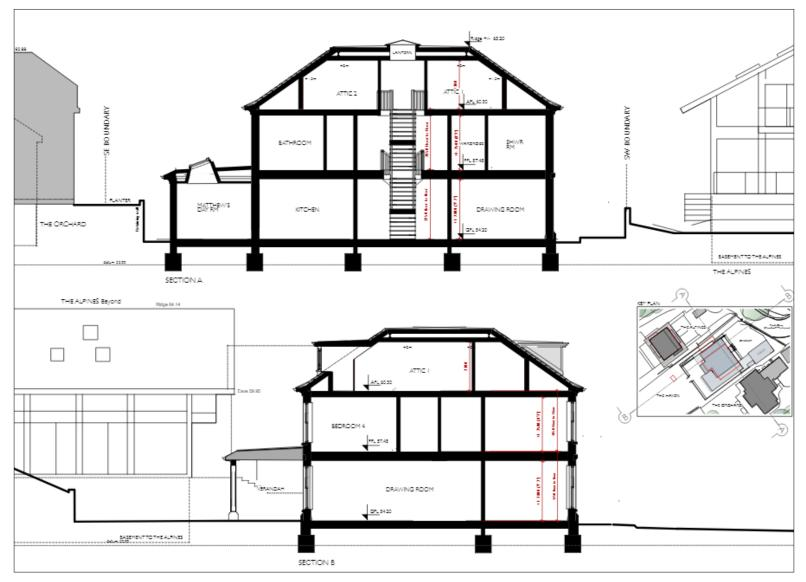
PROPOSED NORTH-EAST AND NORTH-WEST ELEVATIONS



PROPOSED SOUTH-WEST AND SOUTH-EAST ELEVATIONS




PROPOSED SECTION



PROPOSED SECTIONS/STREET SCENE



PHOTOGRAPHS-AERIALVIEW



PHOTOGRAPHS-FRONT OF SITE





PHOTOGRAPHS – SOUTH-EAST AND NORTH-WEST BOUNDARIES



PHOTOGRAPHS – REAR OF EXISTING DWELLING AND LOOKING NORTH-WEST TOWARDS THE ALPINES





PHOTOGRAPHS – NORTH-WEST BOUNDARY AND FRONT OF SITE





PHOTOGRAPHS – LOOKING SOUTH-EAST TO BOUNDARY WITH THE ORCHARD





PHOTOGRAPHS – SHARED ACCESS





PHOTOGRAPHS – SHARED ACCESS



